

MODELING A HUMANITARIAN LOGISTICS INFORMATION SYSTEM'S PROCESSES AND INFORMATION NEEDS

Dimitris Folinas ^{a,*}, Dimitris Aidonis ^a, Charis Achillas ^a

^a Department of Supply ChainMangement, TEI CM, Greece

Abstract: The purpose of this paper is to model the user requirements for an information system for the management of logistics processes of a humanitarian supply chain. The modeling procedure includes the development of the physical architecture as well asUML Diagrams. UML (Unified Modeling Language) is a standard language for specifying, visualizing, constructing, and documenting the artifacts of software systems.

Keywords: Humanitarian Supply Chain, Relief Logistics, Logistics Information Mnagement Systems, Information systems modeling

1. INTRODUCTION

Humanitarian Logistics Management is the process of designing, implementing and controlling efficient / efficient product flow and storage, as well as, relevant information, from the point of origin to the point of consumption, in order to relieve people suffering after a disaster or disorder that affects the operation of a system causing extensive human, material, and environmental damage). In times of these disasters or disorders, the need for accurate and timely information is as crucial as is a rapid and coherent coordination among the international humanitarian community (European Commission, 2007).

Humanitarian Logistics Information Systems (HLIS) have the potential to enable better information sharing between organizations which can enhance the overall humanitarian operation (King, 2005). Effective humanitarian information systems that provide timely access to comprehensive, relevant and reliable information are critical to humanitarian operations.

The purpose of this paper is to model the key functionalities of a HLIS for the management of logistics processes of a humanitarian supply chain. The modeling procedure includes the identification of user requirements and the main modules, and the development of Unified Modeling Language (UML) diagrams. The information system under review is the main deliverable of the research program entitled: Integrated Operations Center for

^{*} dfolinas@gmail.com

Providing Humanitarian Assistance (HELP), financed by the Interreg IPA Cross Border Cooperation Program "Greece - FYROM 2014-2020".

HELP's main objective is the development of two (2) container business centers (a Command Center - C4I Mobile Container and a MEDICAL Treatment Container) to better coordinate and support logistics processes in the case of humanitarian aid. In other words to provide the right supplies to the right place, to the right people, the right time and the right amount as well as to coordinate and manage the resources available, provide a reliable business image and support decision-making.

2. HLIS'S KEY PARAMETERS

The examined system will accept a wide variety of input data from various sources such as, from: human resources, materials' status, monitoring the allocation and use of resources, logistics equipment and tools, telecommunication tools amd platforms, tracking and motion detection systems, external events, etc., in order to disseminate via internet and present in a user-friendly format -in two-dimensional and threedimensional- maps critical information needed to support the decision-making process.

The HLIS will have the ability to archive all aspects of a created events / incidents, so it becomes a powerful and adaptable tool for analyzing any response. Furthermore, what-if scenarios, statistics and reports will be easily generated and shared, that can impact future reresponse planning and execution. As such, it has tremendous utility across all echelons: tactical, operational, and strategic.

According to "Global Symposium +5", the principles of humanitarian information systems are the following:

- Accessibility. Humanitarian information and data should be made accessible to all humanitarian actors by applying easy-to-use formats and by translating information into common or local languages. Information and data for humanitarian purposes should be made widely available through a variety of online and offline distribution channels including the media.
- Inclusiveness. Information management and exchange should be based on collaboration, partnership and sharing with a high degree of participation and ownership by multiple stakeholders including national and local governments, and especially affected communities whose information needs should equally be taken into account.
- Inter-operability. All sharable data and information should be made available in formats that can be easily retrieved, shared and used by humanitarian organizations.
- Accountability. Information providers should be responsible to their partners and stakeholders for the content they publish and disseminate.
- Verifiability. Information should be accurate, consistent and based on sound methodologies, validated by external sources, and analyzed within the proper contextual framework.
- Relevance. Information should be practical, flexible, responsive, and driven by operational needs in support of decision-making throughout all phases of a crisis. Data that is not relevant should not be collected.

- Impartiality. Information managers should consult a variety of sources when collecting and analyzing information so as to provide varied and balanced perspectives for addressing problems and recommending solutions.
- Humanity. Information should never be used to distort, to mislead or to cause harm to affected or at risk populations and should respect the dignity of victims.
- Timeliness. Humanitarian information should be collected, analyzed and disseminated efficiently, and must be kept current.
- Sustainability. Humanitarian information and data should be preserved, cataloged and archived, so that it can be retrieved for future use, such as for preparedness, analysis, lessons learned and evaluation. The use of Open Source Software should be promoted to further enhance access to information by all stakeholders in a sustainable way. When possible, post emergency data should be transitioned to relevant recovery actors and host governments.
- Reliability. Users must be able to evaluate the reliability and credibility of data and information by knowing its source and method of collection. Collection methods should adhere to global standards where they exist to support and reinforce credibility. Reliability is a prerequisite for ensuring validity and verifiability.
- Reciprocity. Information exchange should be a beneficial two-way process between the affected communities and the humanitarian community, including affected governments.
- Confidentiality. The processing of any personal data shall not be done without the prior explicit description of its purpose and will only be done for that purpose, and after prior informed consent of the individual concerned. Sufficient safeguards must be put in place to protect personal data against loss, unauthorized processing and other misuse. If sensitive information is publicly disclosed, the sources of such information will not be released when there is a reasonable risk that doing so will affect the security or integrity of these sources.

Moreover, the following table presents the functional requirements that the managers of the sample identify and assess:

A	Assigning resources to disasters and dealing with emergencies.
	Provide operational status to all parties involved.
	Tracking and tracing of logistics equipment and tools.
	Telecommunication services (local and cloud).
	Tracking and motion detection systems (CCTV, detectors, sensors, alarms, etc.).
	Telecommunication platforms (fixed, satellite, GSM, radio, internet).
в	Real-time reporting on the state of road networks.
	Event management (display, import, modification, deletion).
	Show events on a digital map.
	Ability to present information to mobile phones.
	Provide all the information needed to support the decision-making process.
	Save event-related information in a digital geographic database.
	Ability and recording of business "what-if" scenarios.
	Ability to send individual and mass messages.
	Compatibility and integration with automated object recognition technologies (barcodes, rfid, etc.).
	Creating and managing disaster scenarios.
	Manage communication and exchange of standardized messages.
С	Present availability and operational status of available resources.
	Creation and management of business scenarios that are linked to the occurrence of natural
	disaster events or general events requiring the activation and support of decisions of the humanitarian logistics system.
	Providing real-time information on the state of the materials.
	Dynamic resource sharing.
	Display scenarios on a digital map by retrieving data from the database.
	Providing real-time information on the operational status of logistics equipment and tools.
	Presentation of geographic data in two-dimensional and three-dimensional maps.
	Monitoring the allocation and use of resources.
L	romoring the unocution and use of resources.

Table 1. Classification and categorization of functional requirement

The discussion of the proposed system includes the identification of the modules, the description of the architecture and the key roles.

2.1 HLIS Modules

The information system's functionalities reference model consists of eight (8) modules as presented below:

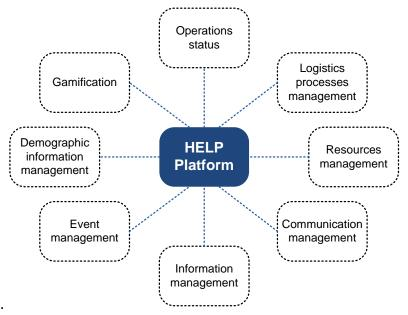


Figure 1. Information system's functionalities reference model

The modules and the corresponding functionalities are presented in the following table:

Module	Functionalities
Operational status	• Create and deliver to all the involved parties the business image in real time
	and on a digital map.
	• Visualize (locate and detect) logistics infrastructure locations and provide
	additional operational status information of available resources and materials.
Logistics	• Maintainng a supplier database and continually updating it, as well as,
processes	continuing training suppliers on how to act in a period of crisis to meet the
management	required standards.
	• Selection of a route to optimize transport and distribution either direct (direct
	- direct transfer from the distribution center to the affected concentration
	points or indirect transfer via intermediate distribution centers).
	• Monitoring (for example, the knowledge of the location of the material in the
	supply chain - where it is located) and tracking (inventory of the previous
	points - how did it arrive?) of the materials.
	• Store and manage inventory for the immediate and satisfactory response to a
	disaster.
Resources	• Inform about the availability and operational status of resources (such as water
management	or food for immediate transport to the affected).
	 Assign resources to disasters and incidents.
	 Monitoring Assignment / Use of Resources.
	Dynamic Resource Sharing.
	• Ability to interface with automated (auto) object recognition technologies
	(barcodes, QR codes, RFID)
Communications	Telecommunication services (local, cloud).
management	• Telecommunication platforms (fixed, satellite, GSM, radio, internet).
	• Integrated monitoring systems (CCTV, detectors, sensors, alarms, etc.).
Information	• Provide all the information needed to support the decision-making process.
management	Geographic information system (GIS) capable of displaying 2D & 3D digital
	maps.
	Geostrategic analysis.
	• Managing online communication and information exchange in the form of
	standardized messages.
	Bulk or individual sending of messages.
Event	• Creation of a new event (real-time or delayed), and their management
management	(modification, deletion, etc.).Link an event to the digital map and:
	 indicating an event on a digital map (google maps, etc.). storing event values d information in a geographic digital information.
	 storing event-related information in a geographic digital information database.
	 recovery from this base. Update real-time event display on Android, IoS, or Windows mobile devices,
	and Internet browsers, and retrieve information from the Geographic Digital
	Information Database.
Manage basic	 Example of grouping information include: age grouping, by region, other
demographic	statistics - aggregated demographic data.
information	statistics - aggi egateu ucinogi apine uata.
Gamification	• Creation and management of business scenarios that are linked to the
Gammeation	occurrence of natural disaster events or general events requiring the activation
	and support of decisions of the humanitarian logistics system.
	 Display scenarios on a digital map by retrieving data from the geographic
	digital information database.
	 Ability to record and maintain business what-if scenarios.
	 Manage scenario reports (predefined - adhoc).

Table 2. Functional requirements of a HLIS of a humanitarian supply chain

2.2 Architecture

The above system will be a Command and Control (C2) architecture of at least 3 levels of multi-level architecture (Web n-tier):

- Client tier / presentation tier / User Interaction will refer to the end-user interface and the presentation of the data. User access to the services available will be through a single technology platform, which will provide the user with identification, personalization and authorized access capabilities.
- The application / business logic tier application layer, which integrates business logic, that is, all business rules that govern the operation of each application.
- The data tier, which is responsible for storing data. It concerns information storage and management systems, whether it concerns transactional data, master data, or aggregate data. Application layer subsystems should be able to share common data models and shared data infrastructure.

2.3 Roles

The final users (actors) of the proposed HLIS are:

- System Administrator: This is the role reserved for MIS administrator.
- GIS Administrator: This is an individual that works with GIS databases and has been assigned the duties of uploading data layers as appropriate for given incidents as well as general use.
- Organization Administrator: This is the individual (or group of individuals) that manages that organization's membership in MIS, keeps contact information up-todate, and supervises orientation and training of MIS. Potential organizations are the following key target groups of users of the proposed MIS:
 - o Different levels of Civil Protection
 - Representatives of all the local, regional, and municipal authorities in the eligible areas
 - o Army
 - Fire Department
 - Emergency medical centers
 - Local, regional, national, European, but also specialized mass-media, which contribute to the promotion of the Programme in the eligible areas
 - Civil Protection and Crisis management policy makers.
- Field team leaders: Individuals or group of individuals that gather, insert operational information and share information with others.

3. UML DIAGRAMS

The purpose of this paper is to model the user requirements for an information system for the management of logistics processes of a humanitarian supply chain. The modeling procedure includes the development of UML Diagrams. The Unified Modeling Language is a language for specifying, constructing, visualizing, and documenting the artifacts of a software-intensive system. Analogous to the use of architectural blueprints in the construction industry, UML provides a common language for describing software models, and it can be used in conjunction with a wide range of software lifecycles and development processes (Booch, Jacobson and Rumbaugh, 1999).

Two types of UML diagrams will be developed in this report:

- Use Case Diagrams, and
- Sequence Diagrams.

3.1 Use Case Diagrams

First, for each role that have been identified in the previous section, a use case diagram is developed to illustrate the functionalities of the proposed system. Use case diagrams are referred to as behavior diagrams used to describe a set of actions (use cases) that the proposed HLIS should or can perform in collaboration with one or more external users of the system (actors).

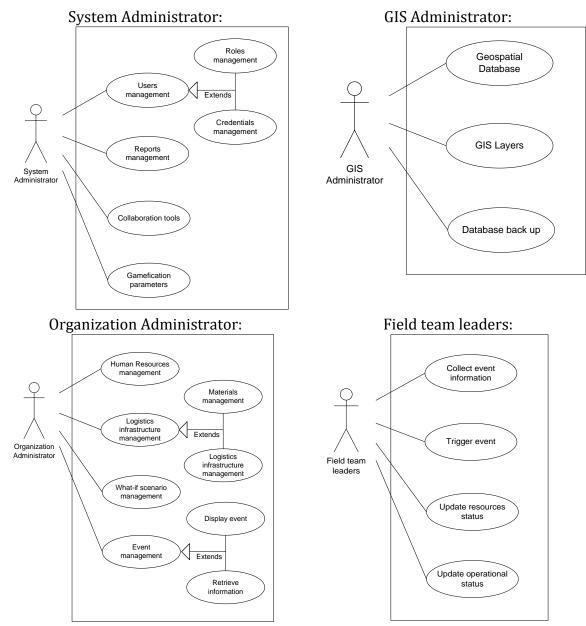


Figure 2. Use cases of HLIS

107

3.2 UML Sequence Diagrams

Moreover, a sequence diagram that involves three of the four roles is provided below to describe interactions among them in terms of an exchange of messages over time and to visualize and validate the event hanling scenario.

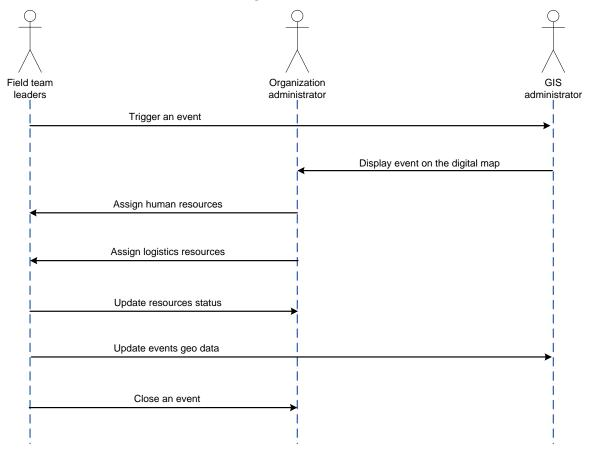


Figure 3. HLIS Sequence diagram

4. CONCLUSIONS

As reported in the Pamela Steele Associates Ltd (PSA) report entitled "Humanitarian supply chain information systems: insights for successful implementation", although each of the parties involved in a humanitarian supply chain uses innovative IT and telecommunication solutions, solutions have not been developed will coordinate these members (PSA, 2015). One reason for this paradoxical phenomenon is the fact that supply chains are still not seen as a critical success factor in a humanitarian aid program (Blansjaar and van der Merwe, 2014).

In recent years, several technological solutions have been developed, such as Helios IP funded by the renowned Fritz Institute. This system has been adopted by major humanitarian organizations such as Save the Children International, World Vision International and Care USA (Blansjaar and van der Merwe, 2014). However, the cost of purchasing and maintaining such a solution is very high especially for the regions that will support the HELP project. An appreciation of the project team is the acquisition of a more flexible and economical technological solution.

Functional requirements capture the intended behavior of the examined HLIS system. This behavior for the focused MIS for the humanitarian logistics system may be expressed as services, tasks or functions the system is required to perform. Use cases are useful in capturing and communicating functional requirements, and as such they play a primary role in product definition. An architecturally relevant subset of the use cases for each of the products to be based on the architecture also plays a valuable role in architecting. They direct the architects to support the required functionality, and provide the starting points for sequence diagrams that are helpful in component interface design and architecture validation.

REFERENCES

- [1] Balcik, B., Beamon, B. M., Krejci, C.C., Muramatsu, K.M. and Ramirez, M., 2009. Coordination in humanitarian relief chains: practices, challenges and opportunities. In: International Journal of Production Economics, 126 (1), pp. 22-34.
- [2] Blansjaar, M. and van der Merwe, C., 2011. The Importance of Information Technology in Humanitarian Supply Chains: Opportunities and Challenges in the Helios Project. In: Christopher., M., Tatham, P. eds. 2011. Humanitarian Logistics: Meeting the Challenge of Preparing for and Responding to Disasters. London; Philadelphia. Kogan Page. pp. 47-64.
- [3] Booch, G., I. Jacobson and J. Rumbaugh (1999) The Unified Modeling Language User Guide, Addison-Wesley, pp. 219-241.
- [4] European Commission (2007) Strengthening humanitarian information systems essential to the coordination of humanitarian assistance through thematic support to the United Nations Office for the Coordination of Humanitarian Affairs (OCHA), Report from European Commission's Directorate-General for European Civil Protection and Humanitarian Aid Operations, Published on 27 Feb 2006 [online], Available at: https://reliefweb.int/report/world/strengthening-umanitarianinformation-systems-essential-coordination-humanitarian.
- [5] Global Symposium +5 (2007) Information for Humanitarian Action, Survey Report,
 [online], Available at: http://www.cdacnetwork.org/contentAsset/rawdata/25414
 395-9c91-4e59-94b2-6af0b7a2d35a/attachedFile.
- [6] King, D. (2005), Humanitarian Knowledge Management, Proceedings of the Second International ISCRAM Conference, Brussels, Belgium, 1-6.
- [7] Pamela Steele Associates Ltd (PSA), 2015. Humanitarian supply chain information systems: insights for successful implementation (White paper). [pdf] Pamela Steele Associates Ltd. Available at: https://www.pamsteele.co.uk/wp-content/uploads/2018/08/PSA-Humlog-IT-WP.pdf [Accessed 1 Aril 2019].
- [8] Rosenberg, D. and K. Scott (1999) Use Case Driven Object Modeling with UML, Addison-Wesley.
- [9] Schneider, G. and J. Winters, (1998) Applying Use Cases: A Practical Guide, Addison-Wesley.